

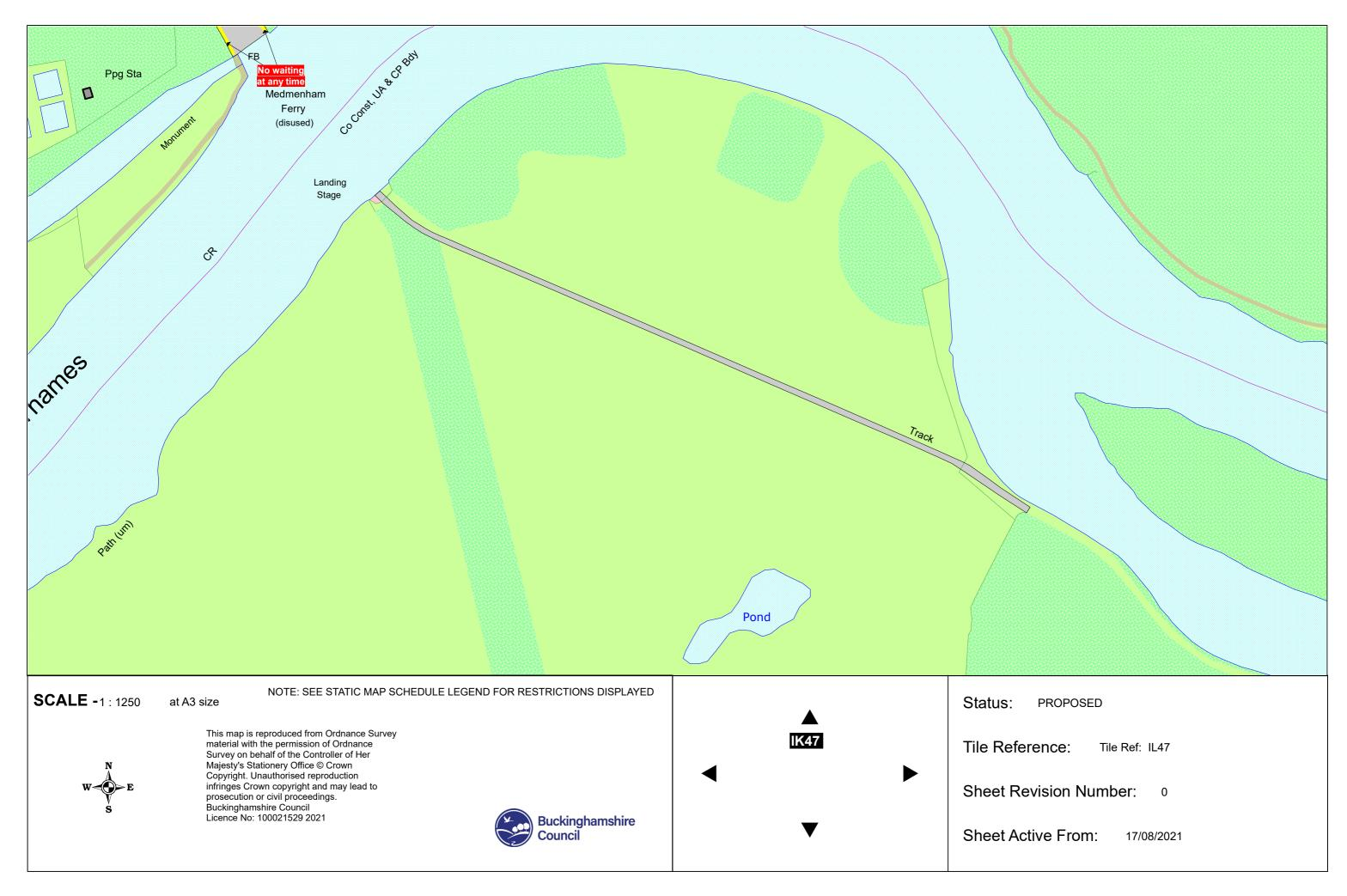
PROPOSED

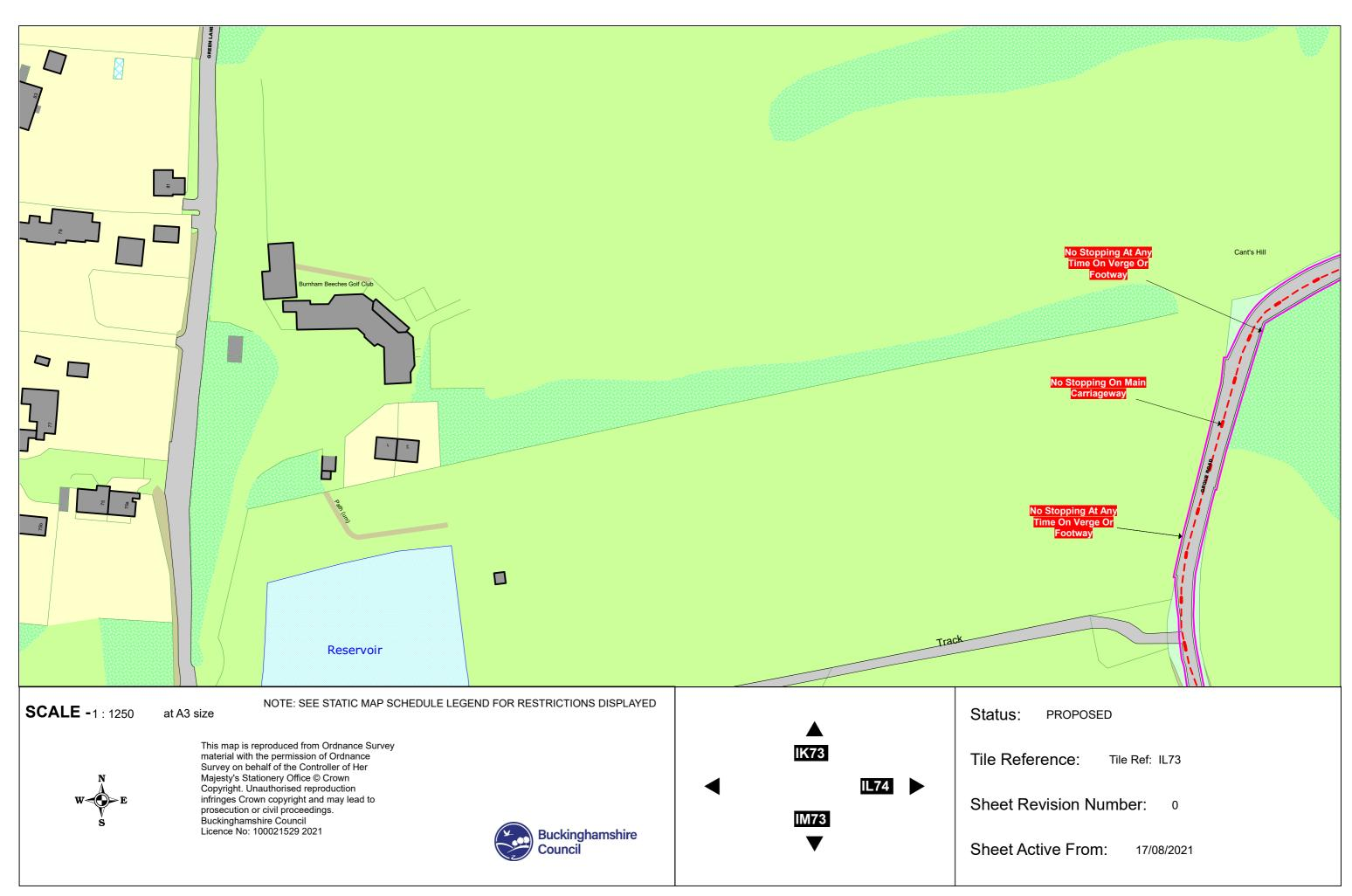
Tile Ref: IK74

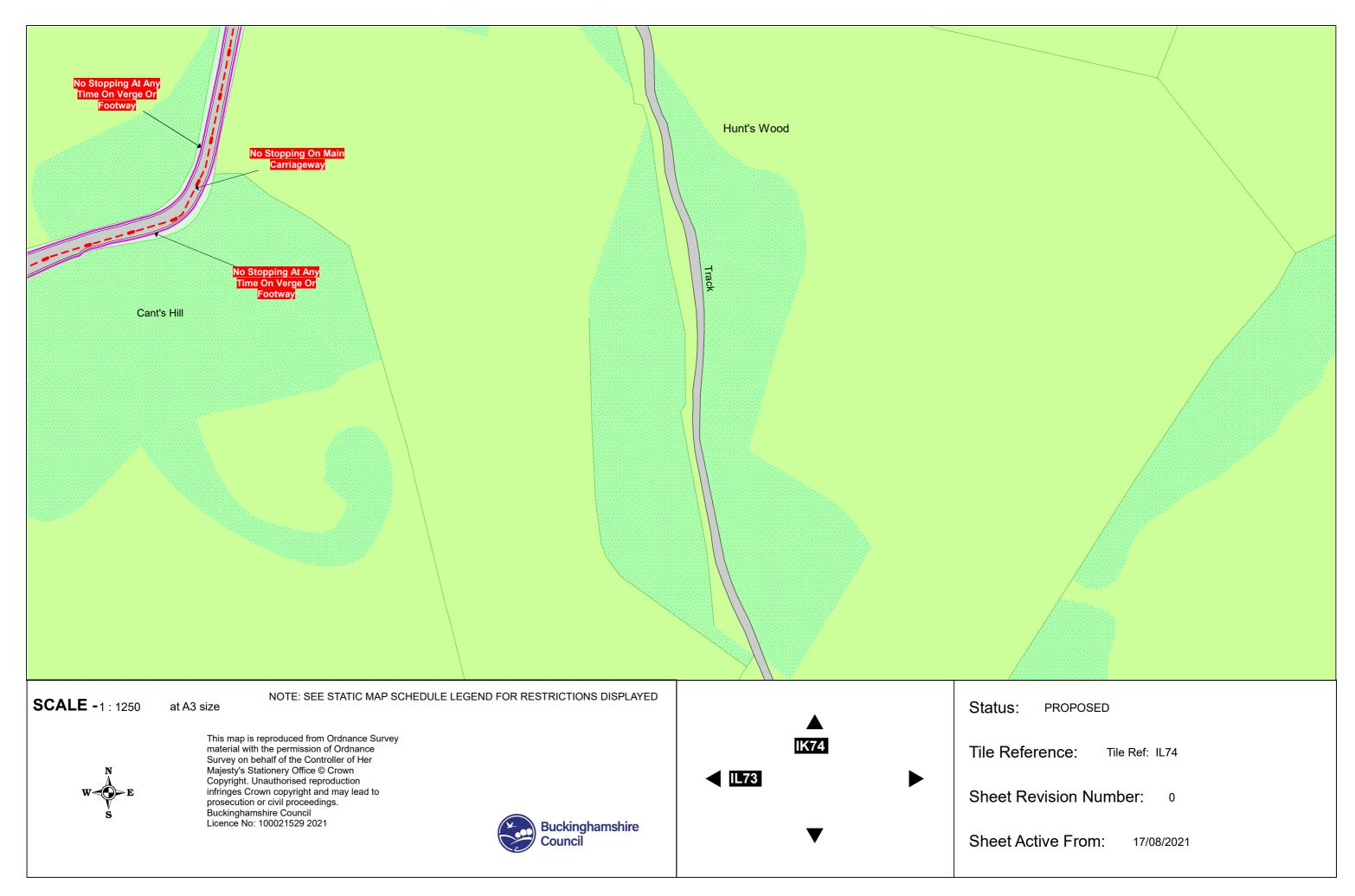
Sheet Revision Number: 0

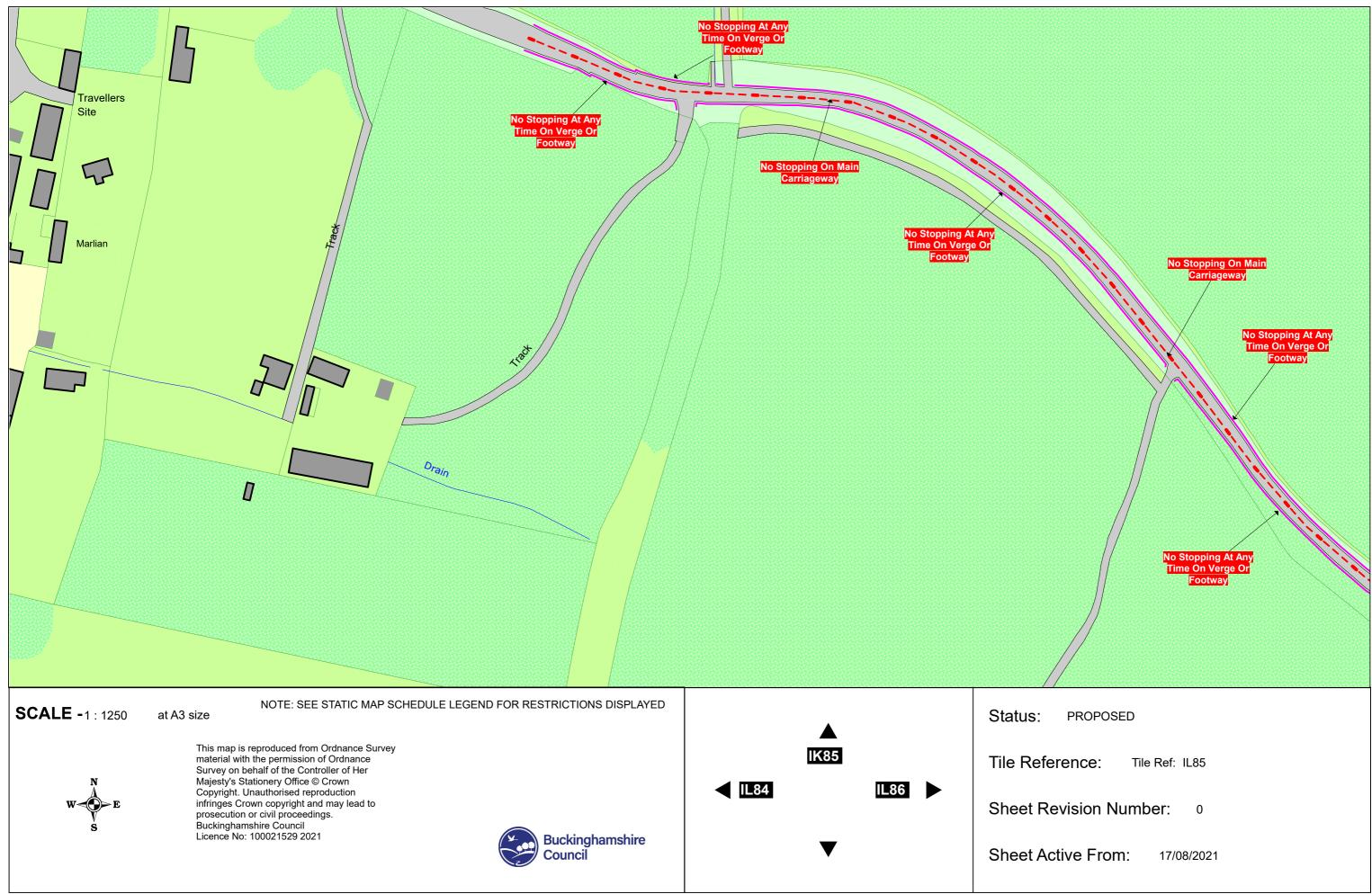
17/08/2021

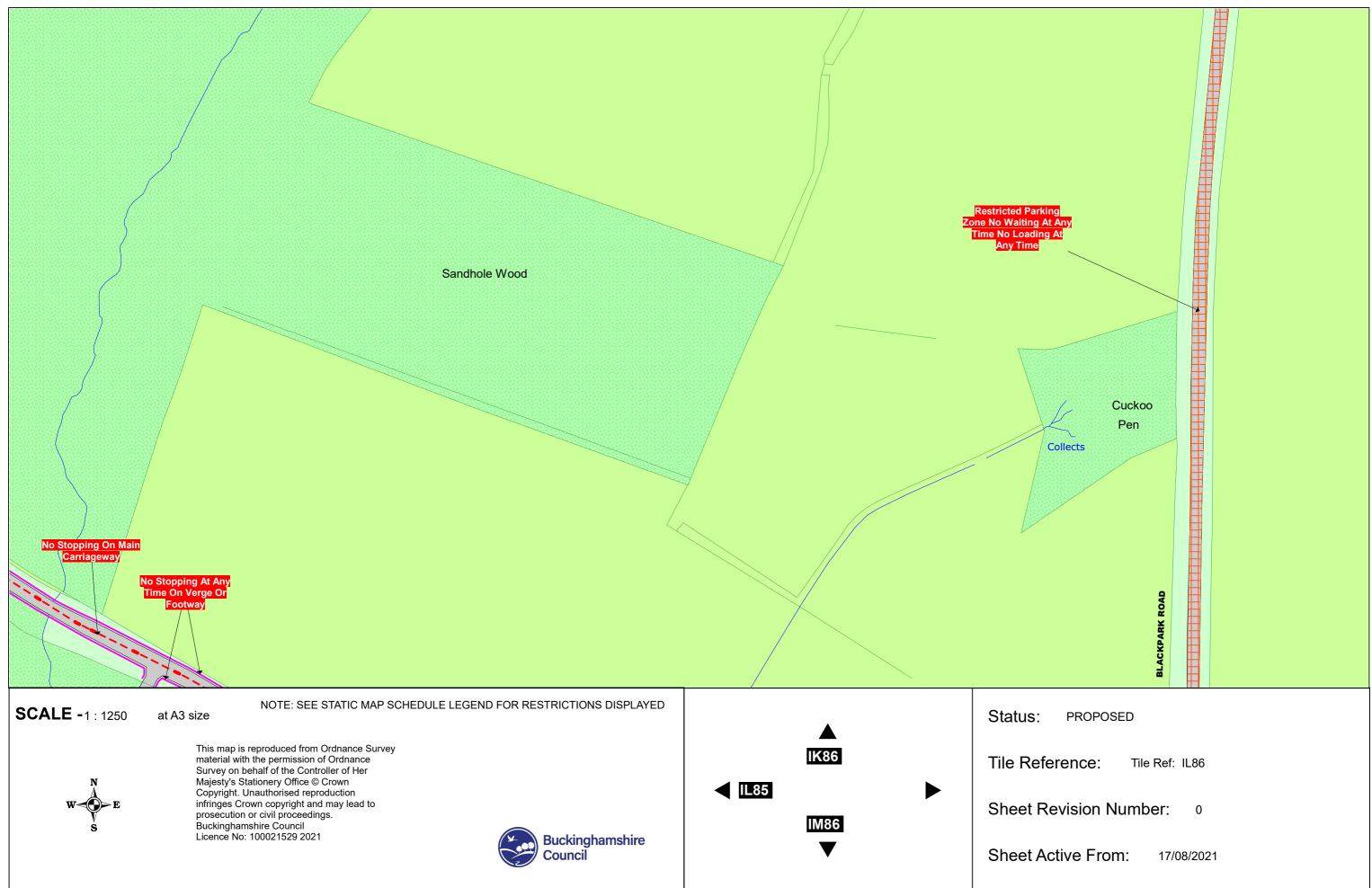










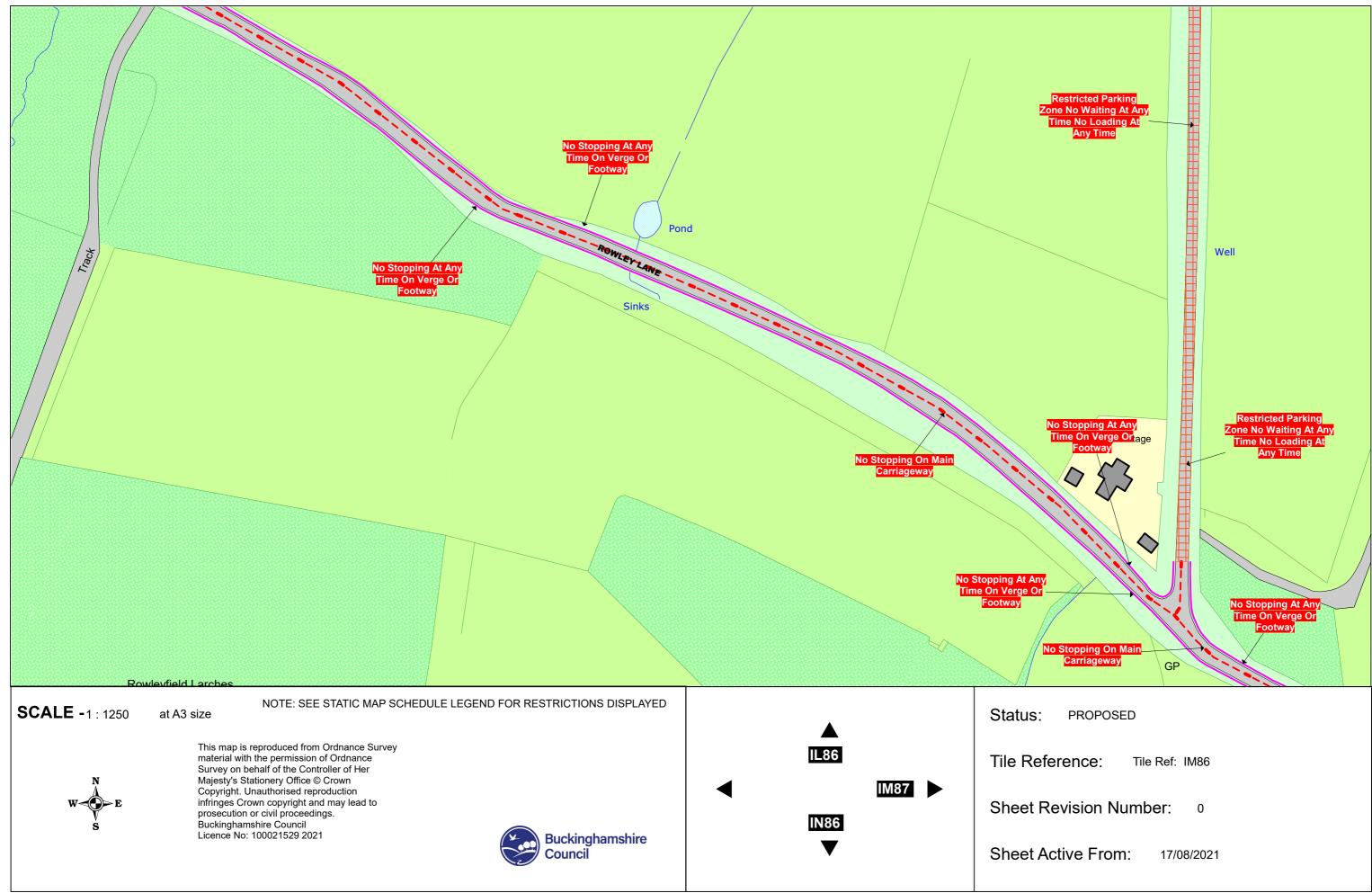


Pond o Stopping At An me On Verge O HAZELHURST ROAD BENTLEY PAR NOTE: SEE STATIC MAP SCHEDULE LEGEND FOR RESTRICTIONS DISPLAYED **SCALE -**1 : 1250 at A3 size Status: This map is reproduced from Ordnance Survey IL73 material with the permission of Ordnance Tile Reference: Survey on behalf of the Controller of Her Majesty's Stationery Office © Crown Copyright. Unauthorised reproduction infringes Crown copyright and may lead to prosecution or civil proceedings. Buckinghamshire Council Licence No: 100021529 2021 Buckinghamshire ▼ Council

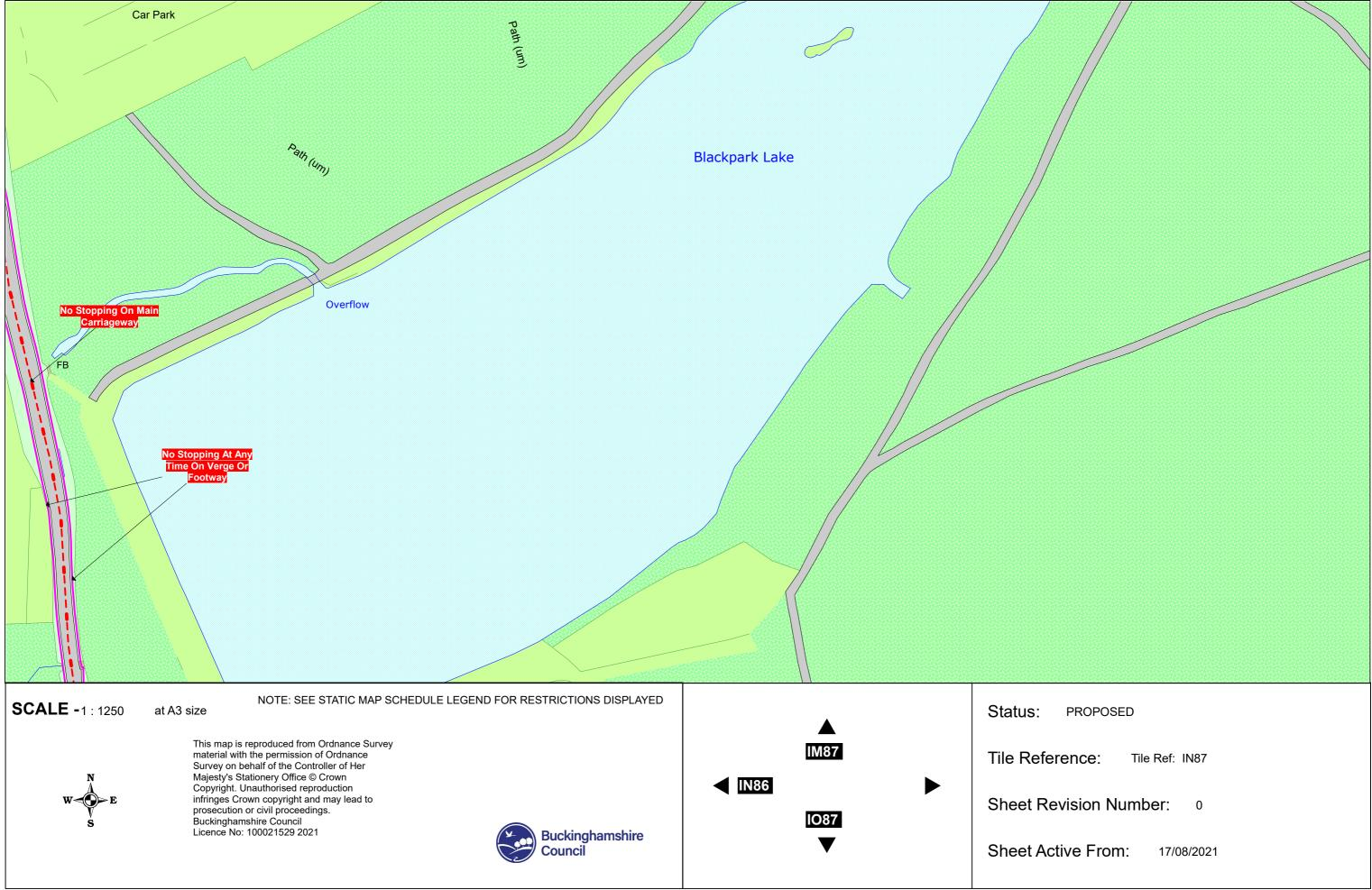
The Buckinghamshire Council (Prohibition of Waiting, Loading and Stopping) and (On-Street Parking Places) Order 2021

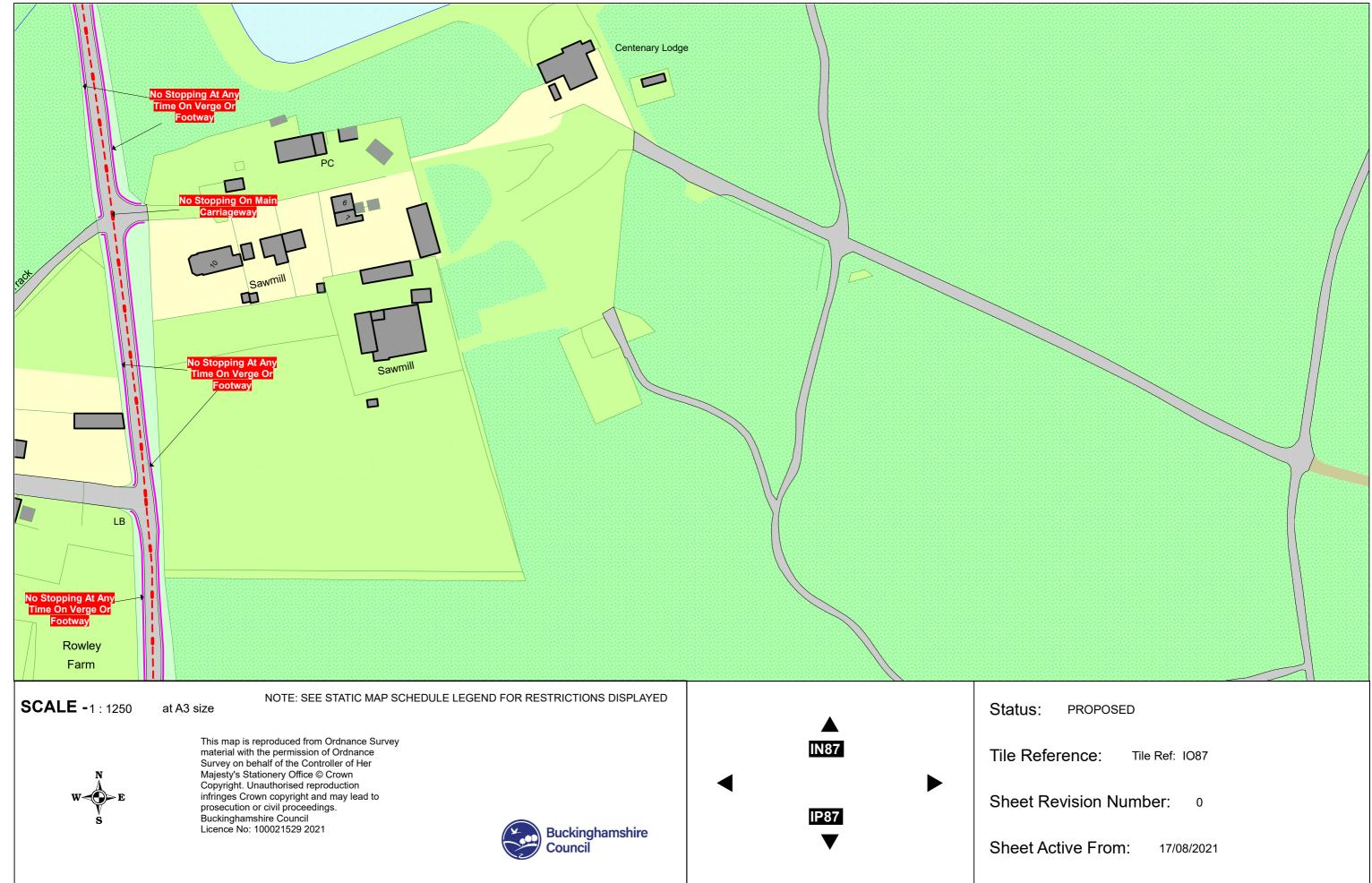


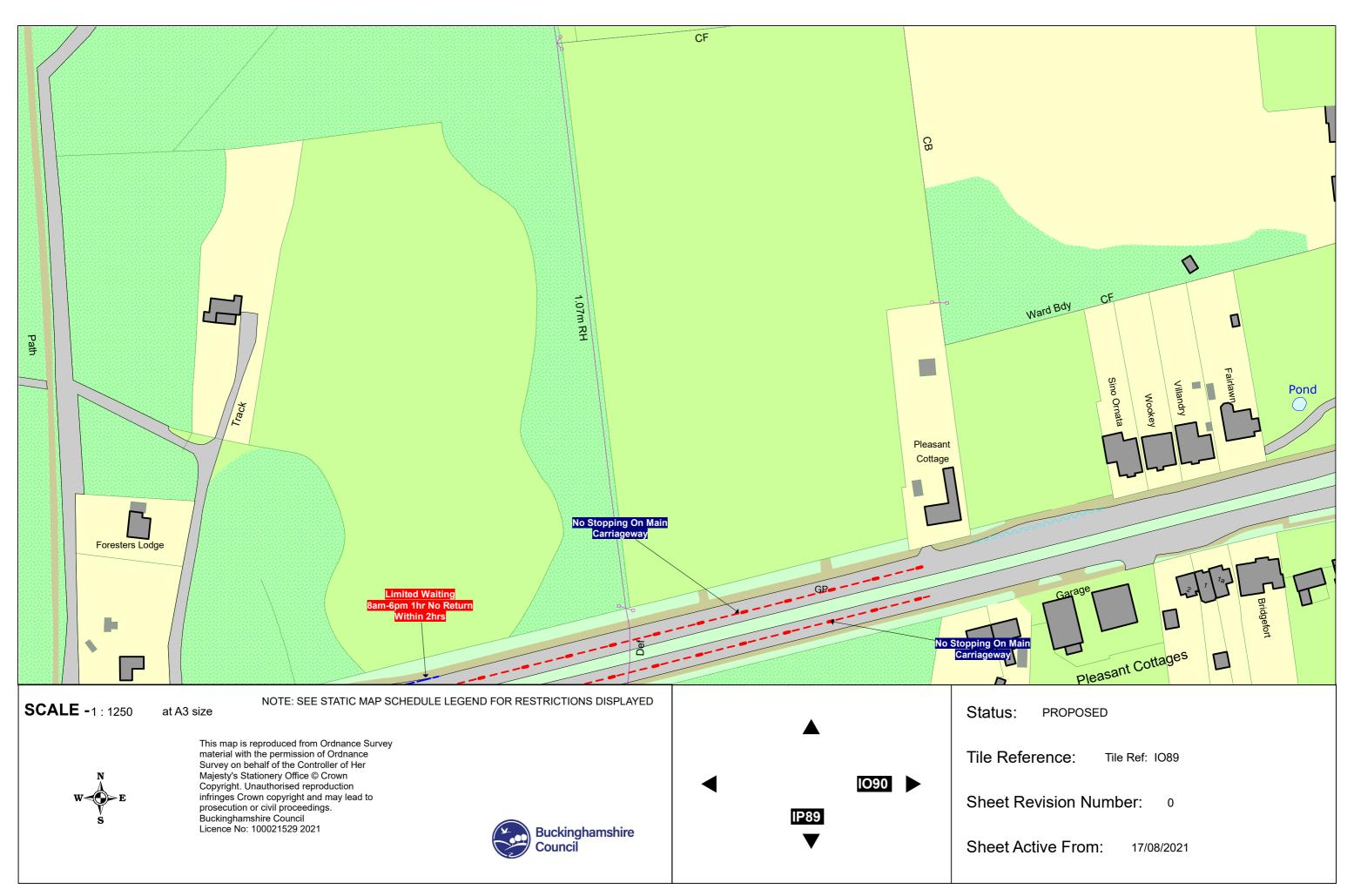
Sheet Active From: 17/08/2021

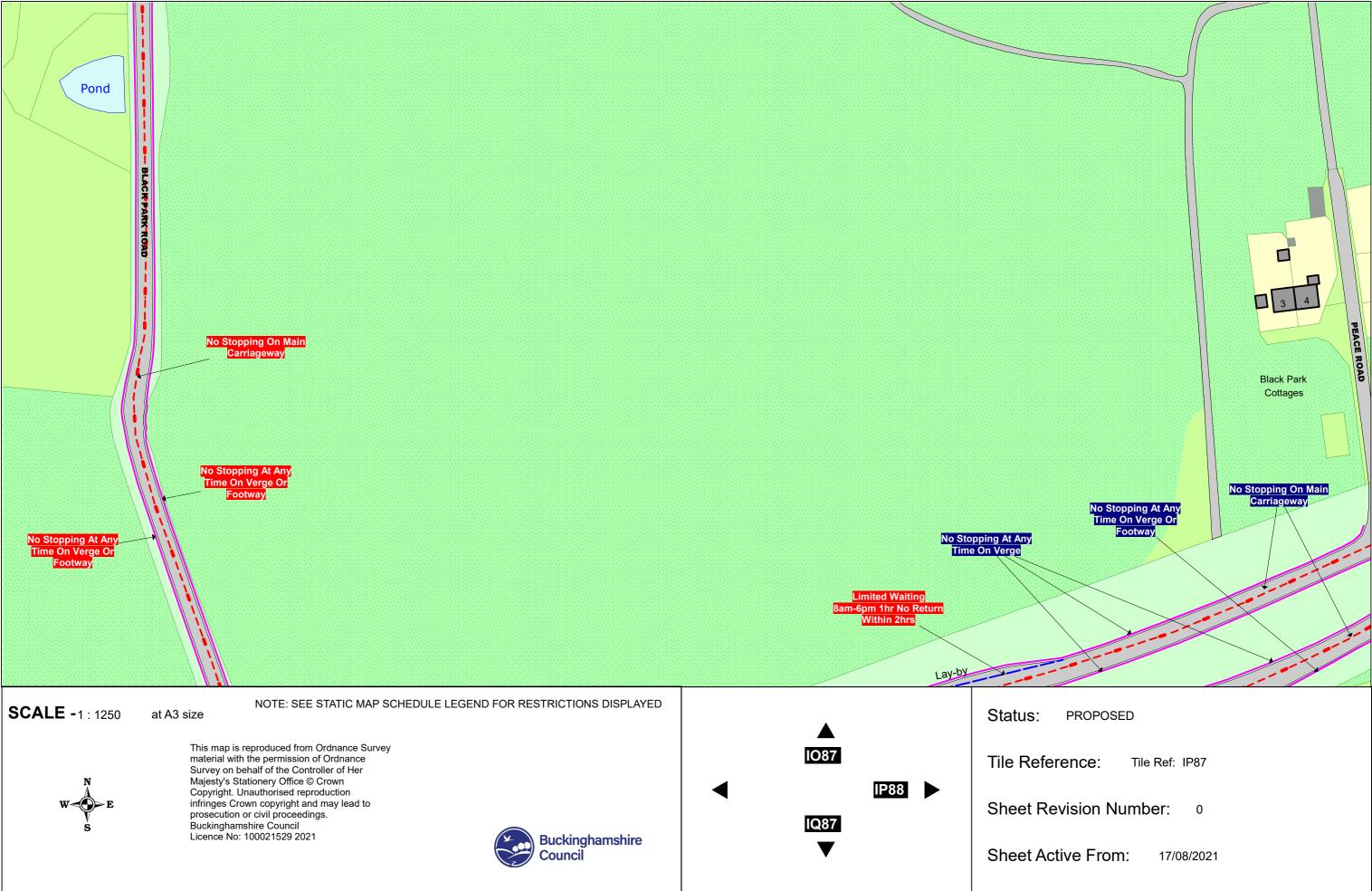


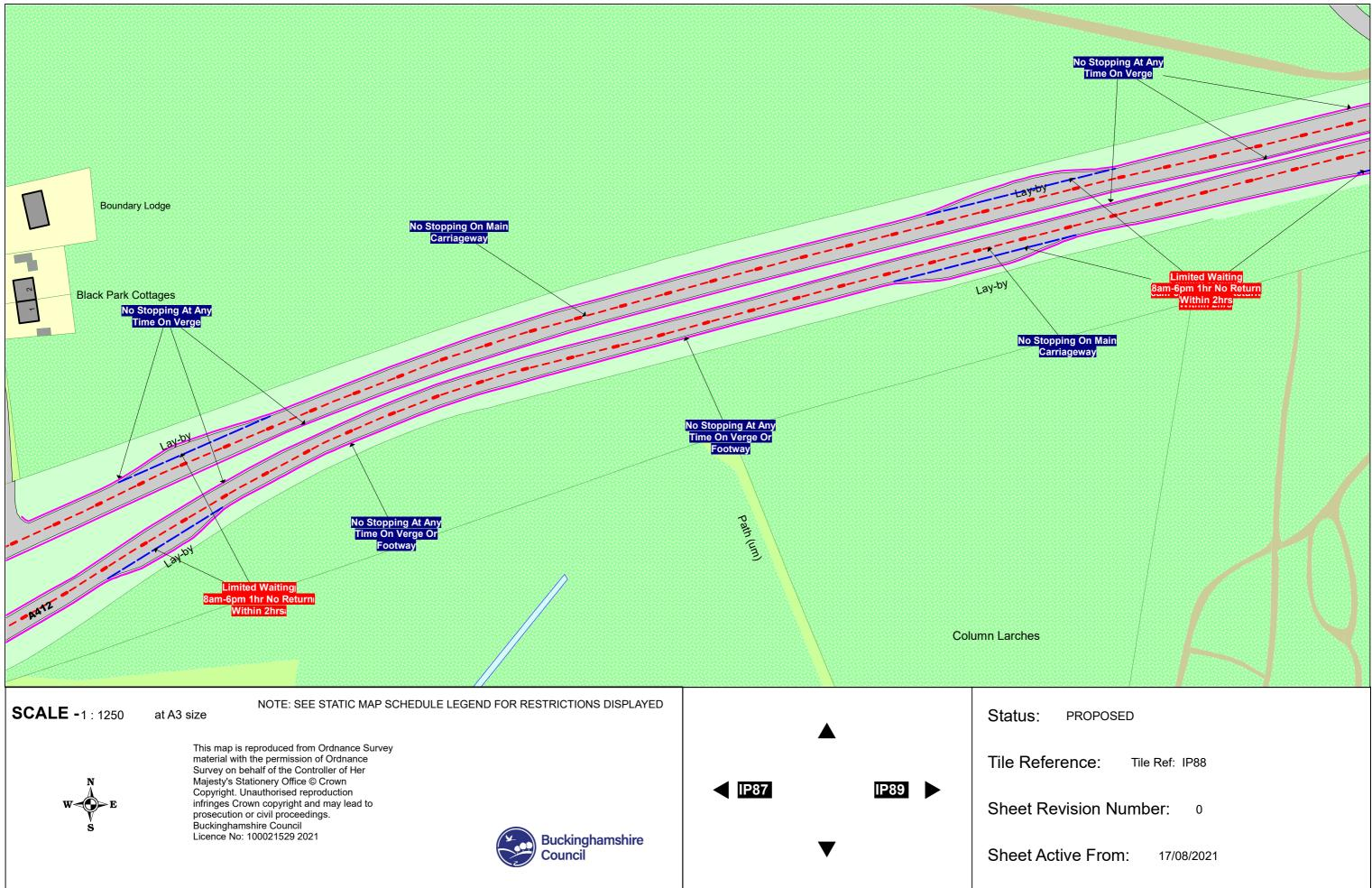


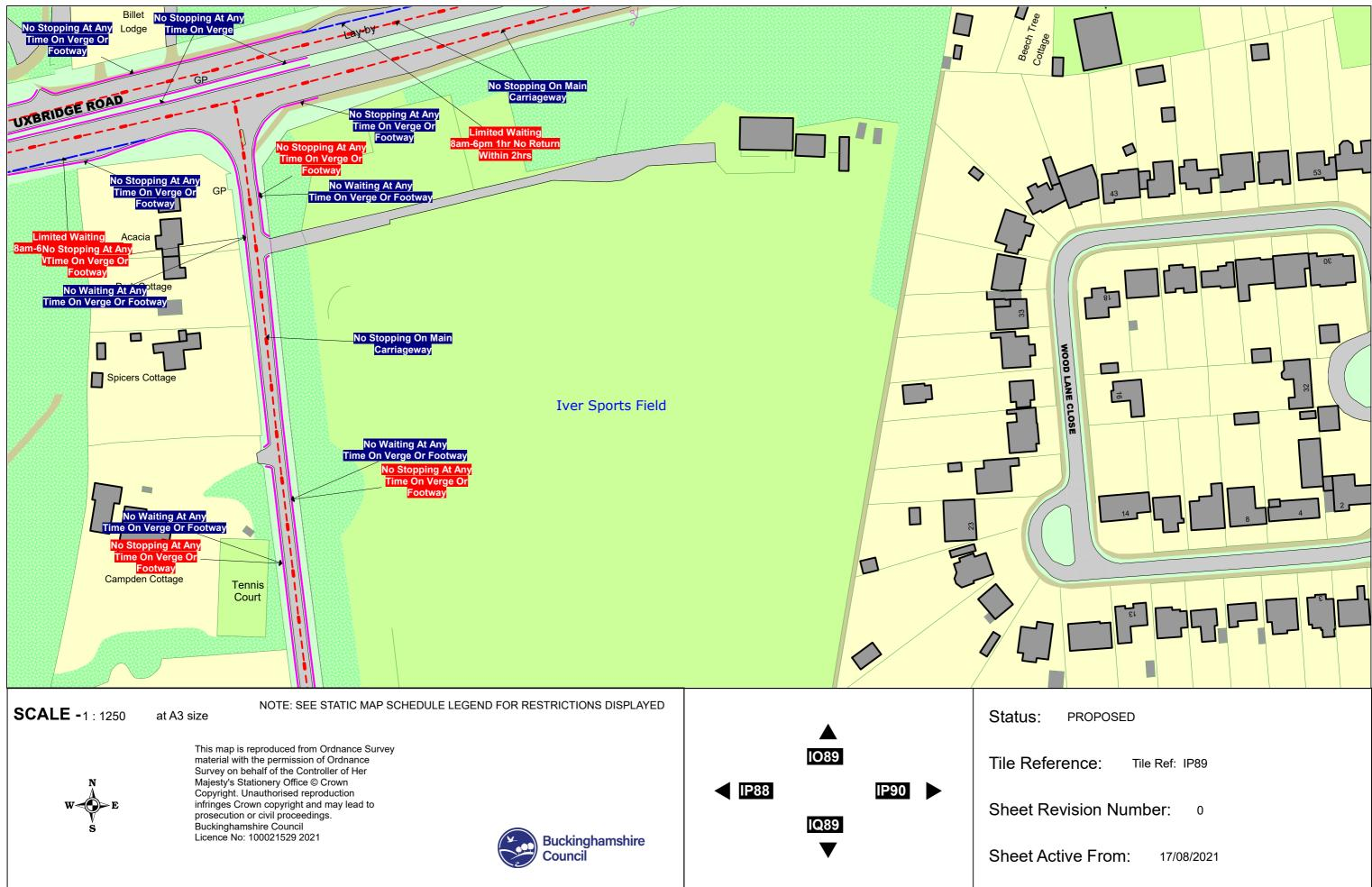


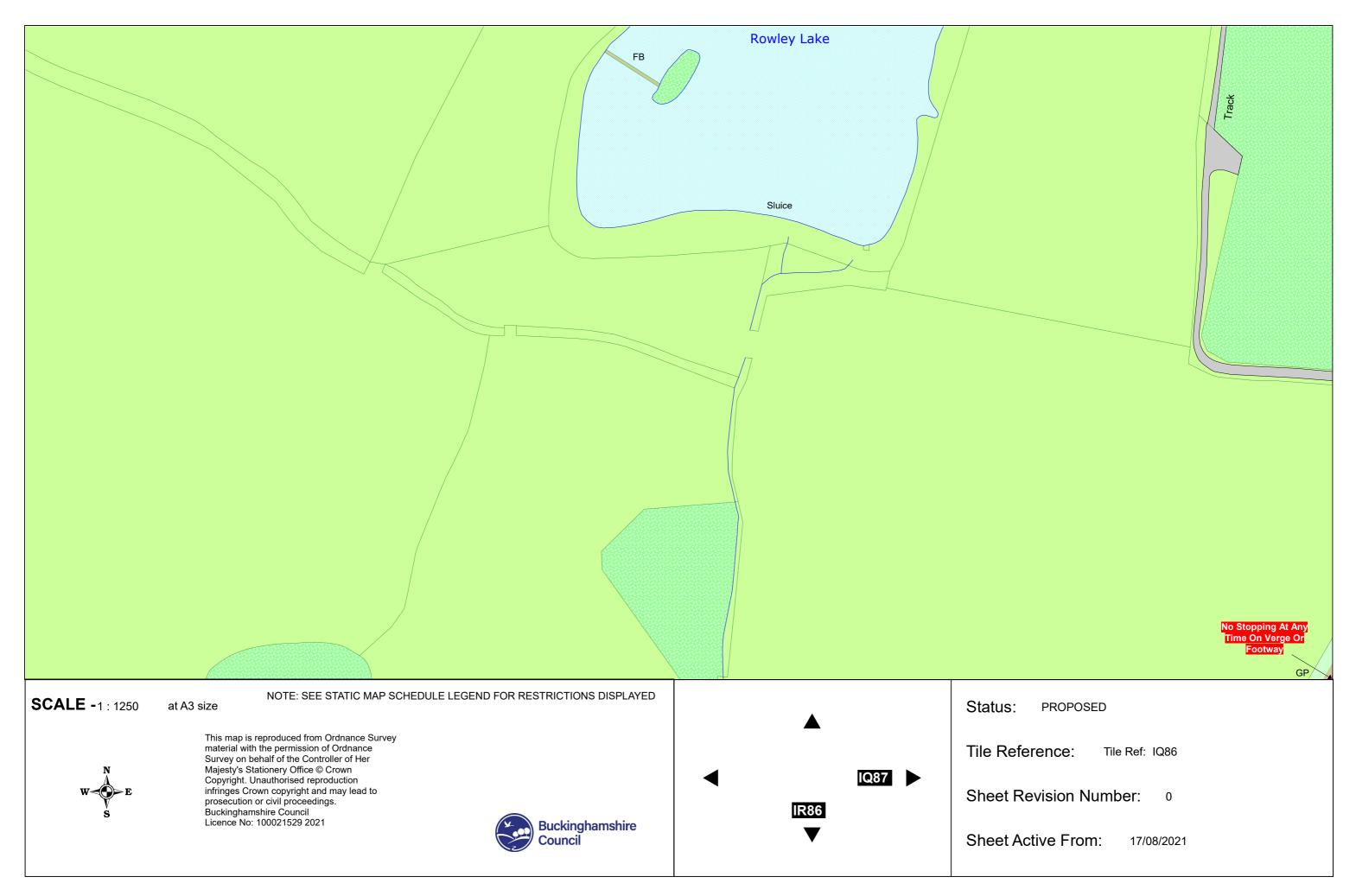


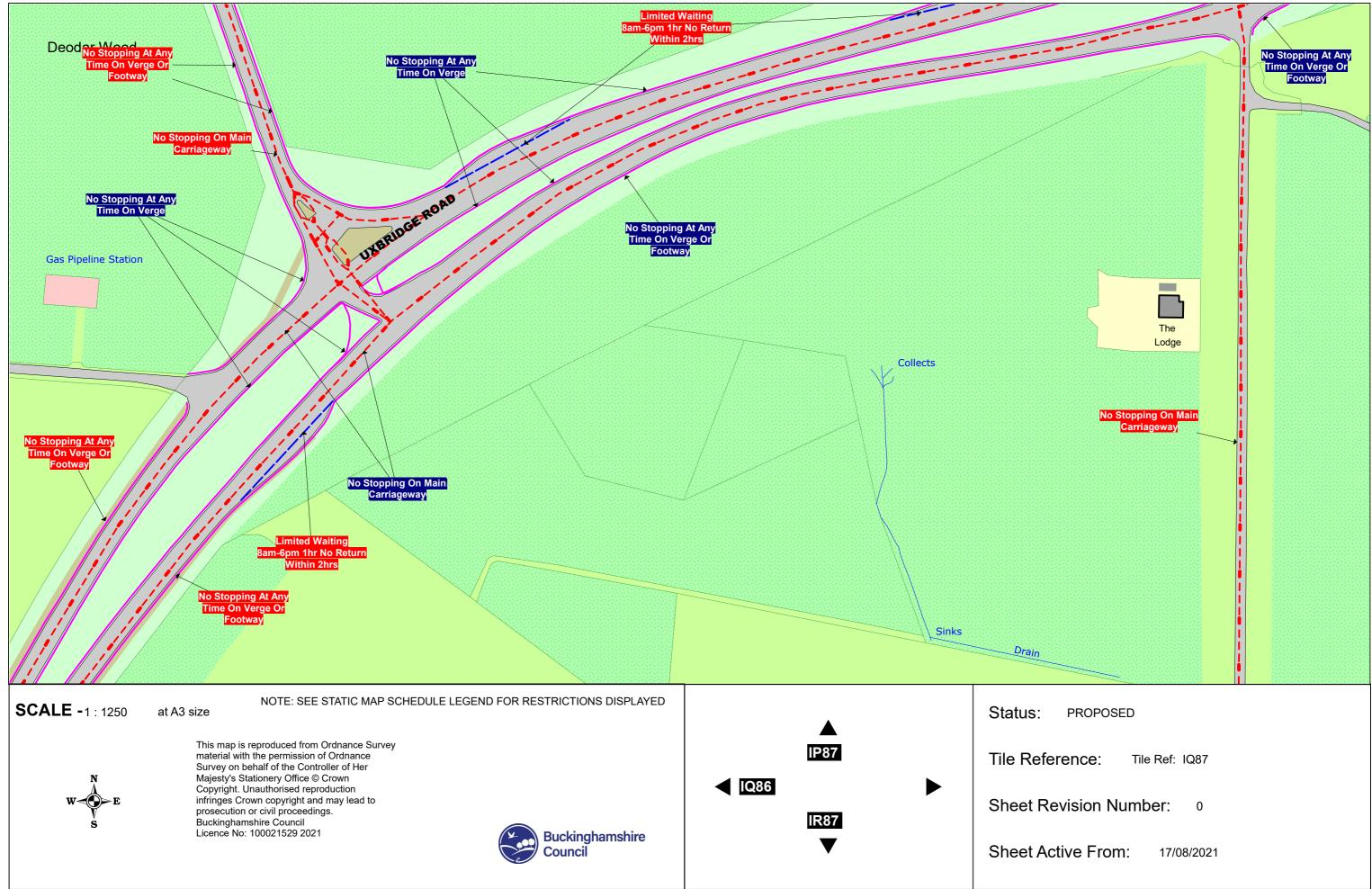


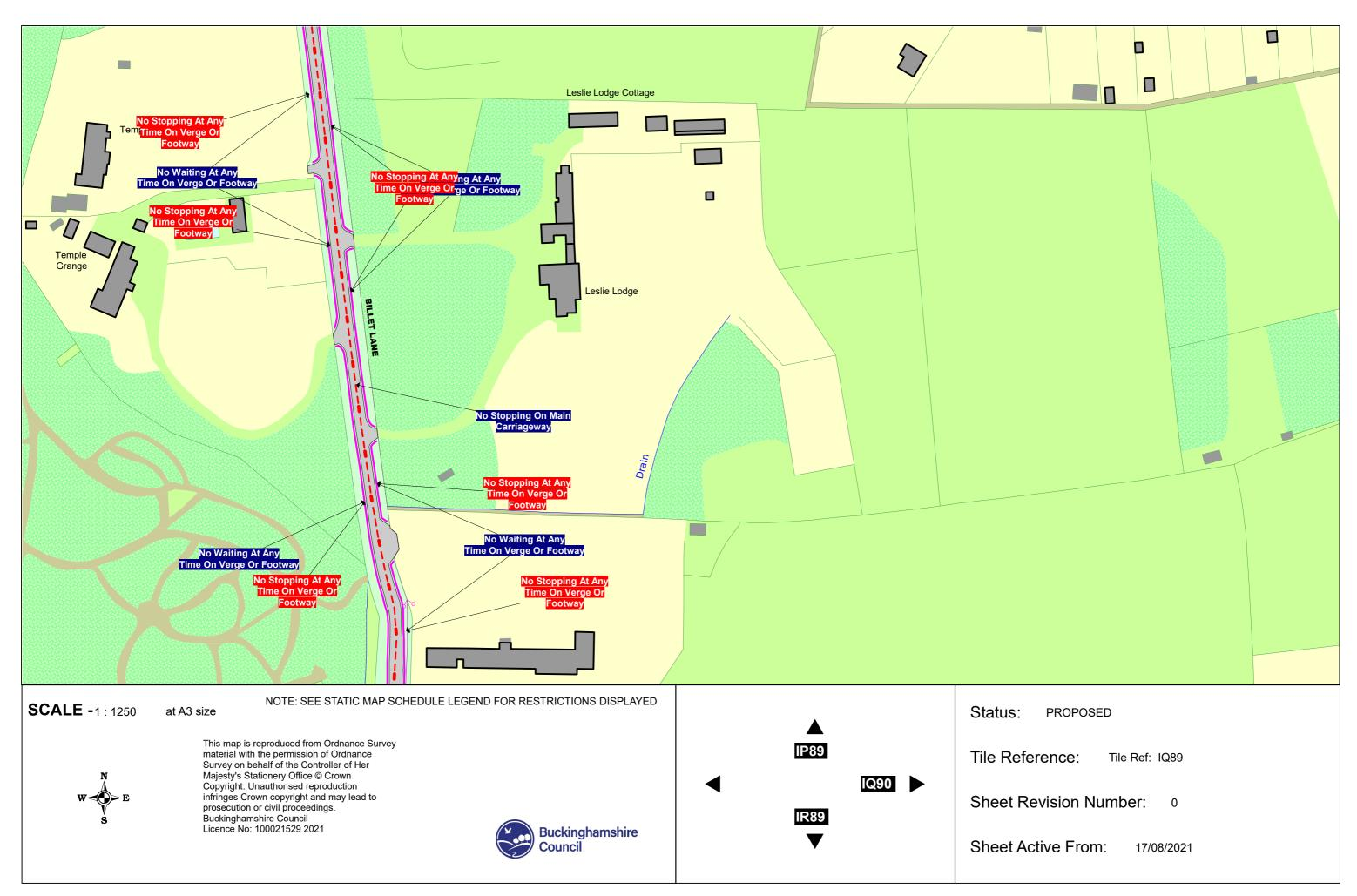


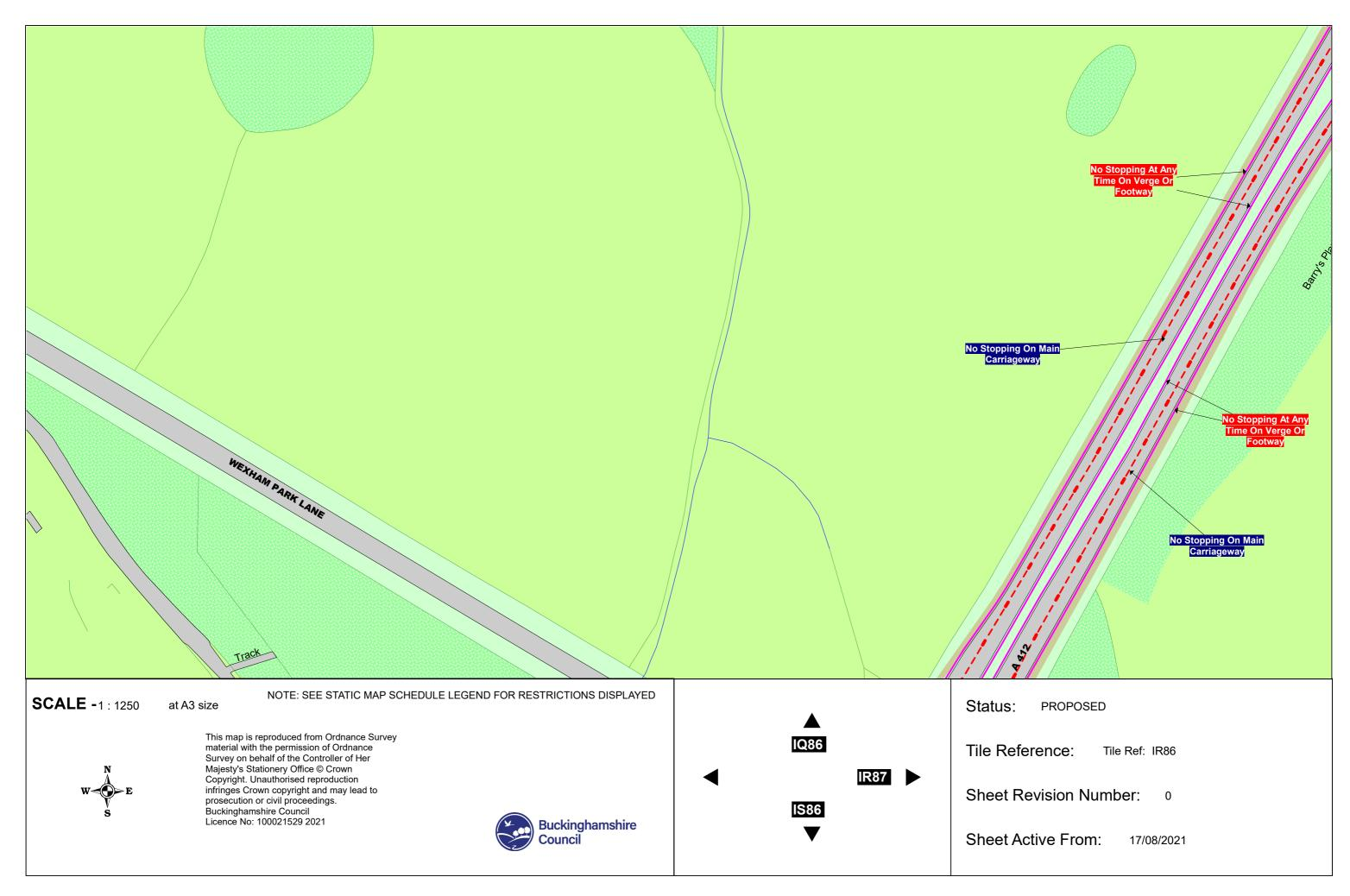





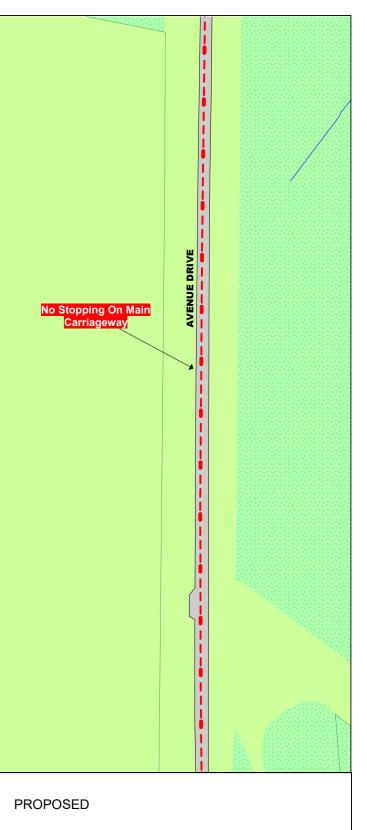








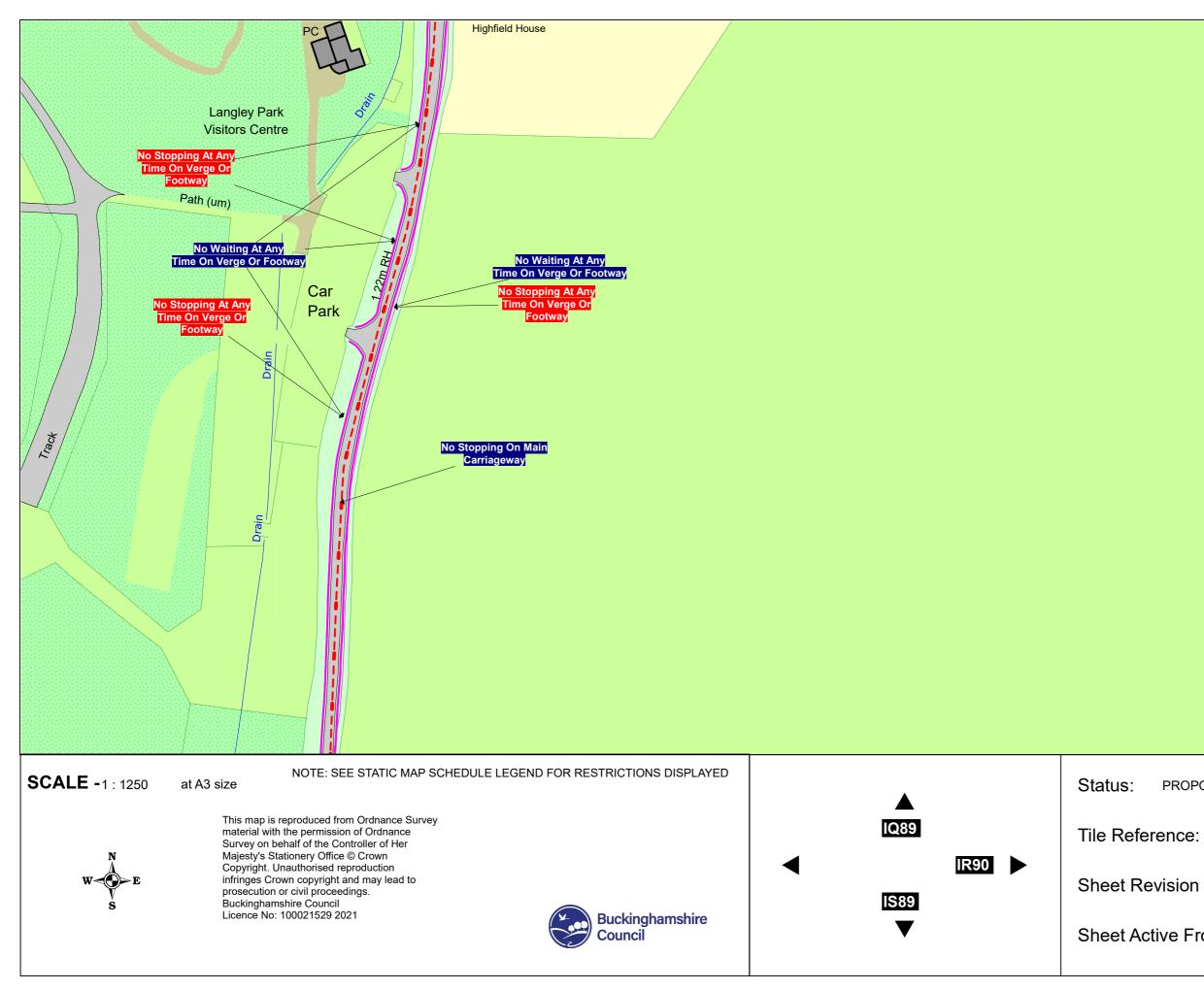




Tile Ref: IR87

Sheet Revision Number: 0

Sheet Active From: 17/08/2021

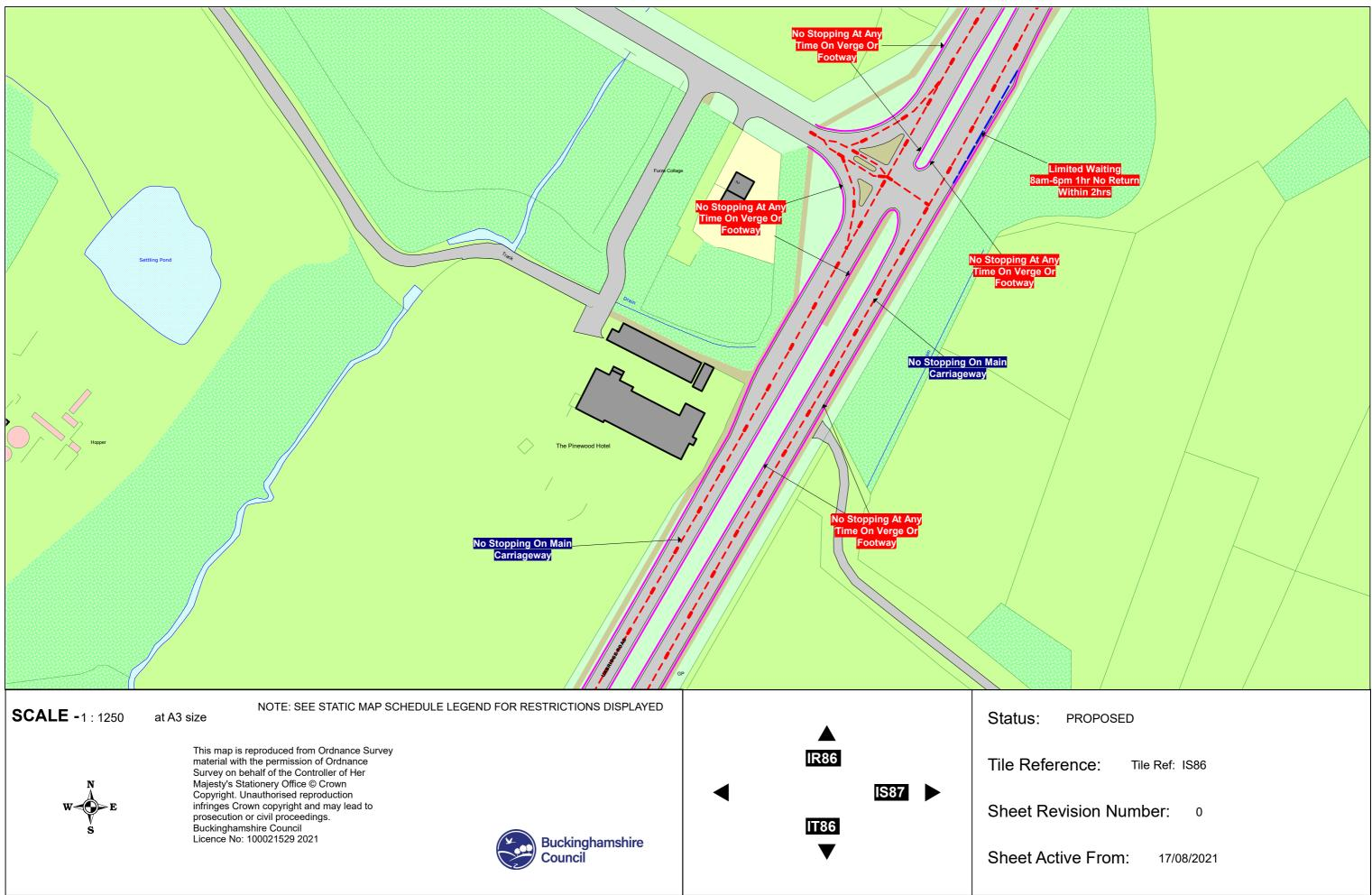


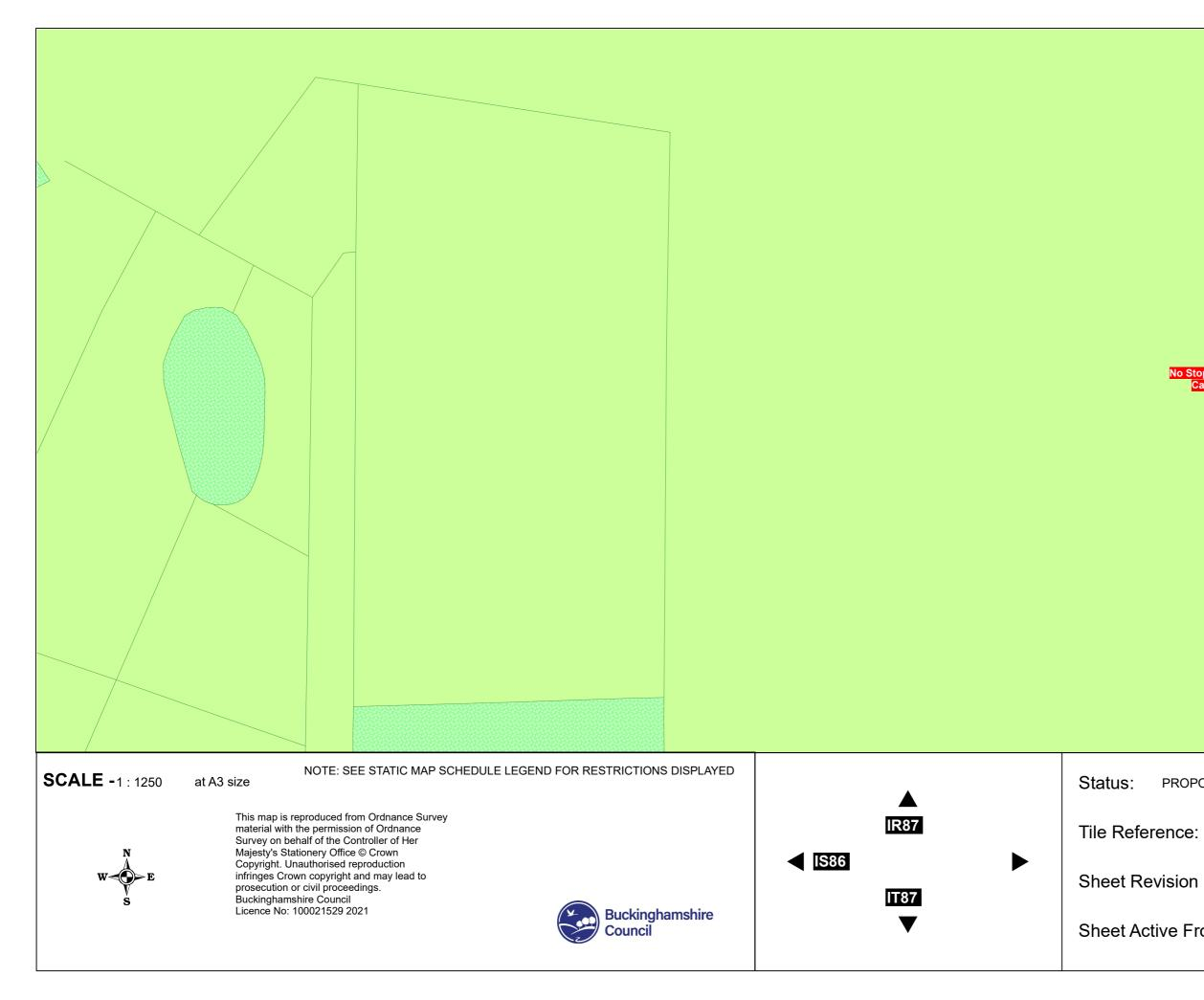
PROPOSED

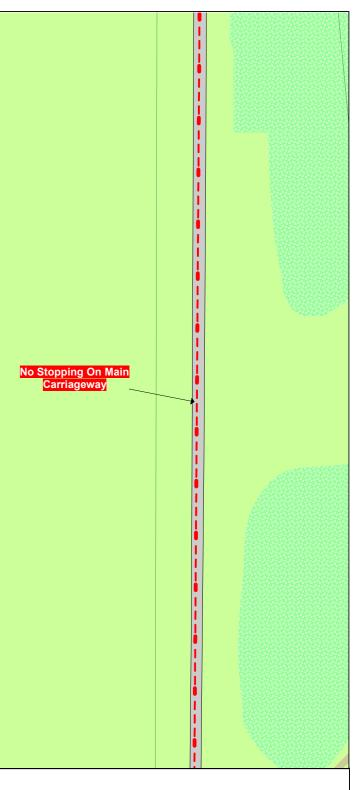
Tile Ref: IR89

Sheet Revision Number: 0

Sheet Active From: 17/08/2021







PROPOSED

Tile Ref: IS87

Sheet Revision Number: 0

Sheet Active From: 17/08/2021

